

GETTING TO AND FROM OPTUS STADUM A GUIDE TO USING TRANSPERTH'S PUBLIC TRANSPORT SYSTEM

Published October 2022



Contents

Precinct Map	4-5
Transperth System Map	6-7
Travel by Bus	8-9
Bus Route 650 - Karrinyup Bus Station	10-11
Bus Route 652 - Mirrabooka Bus Station	12-13
Bus Route 653 - Morley Bus Station	14-15
Bus Route 654 - Ellenbrook Town Centre	16-17
Bus Route 655 - Kalamunda Bus Station	18-19
Bus Route 656 - Canning Vale	20-21
Bus Route 657 - Curtin University Bus Station	22-23
Bus Route 658 - Hamilton Hill	24-25
Bus Route 659 - Fremantle Station	26-27
Bus Route 661 - Perth CBD	28-29

Transperth operates an extensive public transport network to get patrons to and from Optus Stadium.

The event transport network connects event-goers with the Perth CBD and the wider metropolitan area.

Tickets to Optus Stadium events include the cost of travel on all Transperth services for three hours before, during and after the event, or until end of service, whichever occurs first.

Please note that the services outlined in this brochure will vary depending on the event, and we ask that all passengers use the Transperth JourneyPlanner to accurately plan their trip prior to an event.

To use JourneyPlanner, download the Transperth app or visit transperth.wa.gov.au



Precinct Map

The Stadium precinct includes a purpose built train and bus station to accommodate large crowds attending events at Optus Stadium.

Transperth services operate from the following locations:

Perth Stadium Station

There are two train station concourses, with the Western Concourse serving passengers for the Joondalup and Fremantle Lines, and the Eastern Concourse serving the Armadale Line and shuttles into Perth Station.

Perth Stadium Bus Station

The bus station has 22 bus stands which accommodate the suburban event bus network, as well as Perth CBD services.

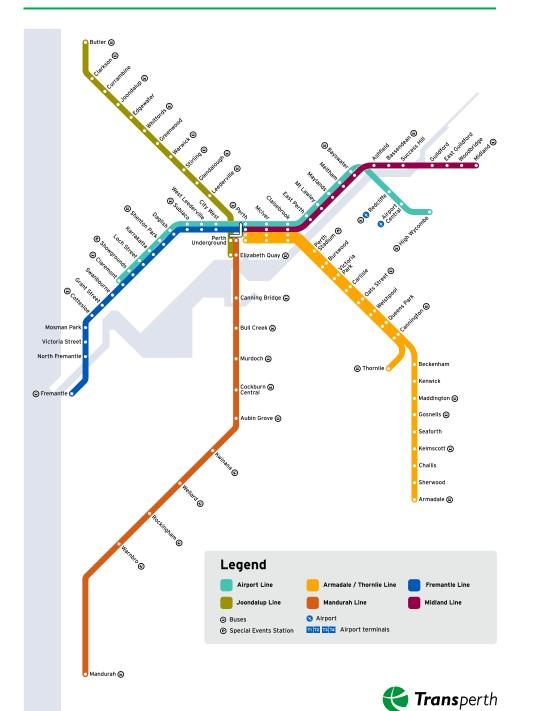
East Perth Station

Passengers for the Midland and Airport Lines can choose to walk over the Windan Bridge to East Perth Station.

Heading to the Stadium Parklands on the weekend?

Armadale Line trains stop at Stadium Station all day Saturday, Sunday and on public holidays.

Transperth System Map



Travel By Train



The information below provides an overview of travel to Optus Stadium by train for full-capacity events. Train services will be adjusted to fit the specific event profile.

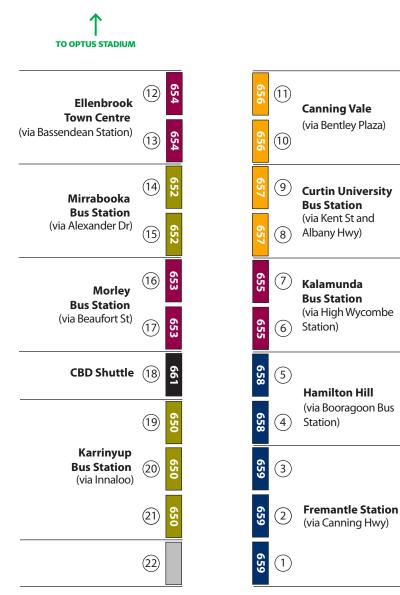
Please visit transperth.wa.gov.au to plan your journey.

Train line	Public transport options
Armadale	To: Take an Armadale Line train straight to Perth Stadium Station.
Line	From: Take an Armadale Line train from the Eastern Concourse at Perth Stadium Station.
Thornlie	To: Take a Thornlie Line train to Perth Stadium Station.
Line	From: Take an Armadale Line train from the Eastern Concourse at Perth Stadium Station to Cannington Station and then a train replacement bus (Route 908) to Thornlie Station.
Fremantle Line	To: For weekend events, take a special event train on the Fremantle Line directly to Perth Stadium Station. Alternatively, catch a timetabled train to Perth Station and transfer to a shuttle service to Perth Stadium Station.
	From: Take a Fremantle Line train from the Western Concourse at Perth Stadium Station. Services operate express to City West then all stops to Fremantle. Alternatively take a train to Perth from the Eastern Concourse and transfer to the Fremantle Line.
Joondalup Line	To: For weekend events, take a special event train on the Joondalup Line directly to Perth Stadium Station. Alternatively, catch a timetabled train to Perth Underground and transfer to a shuttle service to Perth Stadium Station.
	From: Take a Joondalup Line train from the Western Concourse at Perth Stadium Station. Services operate express to Leederville then all stops to Butler (please note some services terminate at Clarkson Station). Alternatively take a train to Perth from the Eastern Concourse and transfer to the Joondalup Line.
Mandurah Line	To: Catch a train to Perth Underground, then catch a Stadium shuttle service from Perth Station to Perth Stadium Station.
Line	From: Take a Perth shuttle service from the Eastern Concourse at Perth Stadium Station, then change to a Mandurah Line train at Perth Underground.
Midland Line	To: Catch a train to East Perth Station and walk over the Windan Bridge. Alternatively, catch the train to Perth Station and change to a Stadium shuttle service.
Airport Line	From: Walk over the Windan Bridge to East Perth Station. Alternatively, catch a Perth shuttle from the Eastern Concourse at Perth Stadium Station and change in Perth to a Midland or Airport Line service.

0

Perth Stadium Bus Station Stand Allocations

Please note, bus services and stand allocations may vary depending on the event.



All services from Stands 1–5 stop at Canning Bridge Station.

Travel By Bus



The information below provides an overview of travel to Optus Stadium by bus for full-capacity events. Bus services will be adjusted to fit the specific event profile.

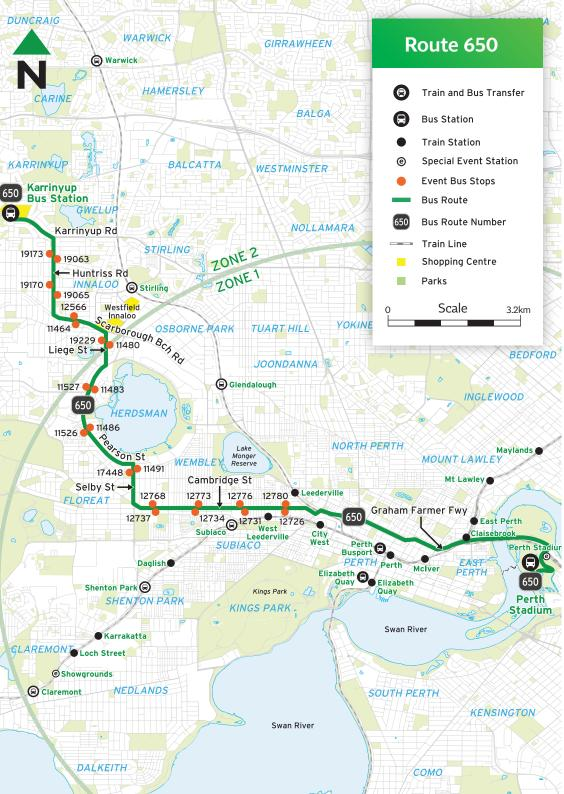
Event bus services will operate limited stops and be scheduled to start arriving at the Stadium up to two hours prior to the start of the event.

When held on a weekday, services will differ and there will be no suburban event buses or direct Joondalup/Fremantle line trains before the event.

Please visit transperth.wa.gov.au to plan your journey.

Bus route	Departing (towards Optus Stadium)
650	Karrinyup Bus Station via Innaloo
652	Mirrabooka Bus Station via Alexander Dr
653	Morley Bus Station via Beaufort St
654	Ellenbrook Town Centre via Bassendean Station
655	Kalamunda Bus Station via High Wycombe Station
656	Canning Vale via Bentley Plaza
657	Curtin University Bus Station via Kent St and Albany Hwy
658	Hamilton Hill via Booragoon Bus Station (express between Canning Bridge and Perth Stadium Bus Station)
659	Fremantle Station via Canning Hwy
661	CBD shuttle operating along St Georges Tce and Adelaide Tce

Please note event buses stop running 45 minutes after the conclusion of the event.

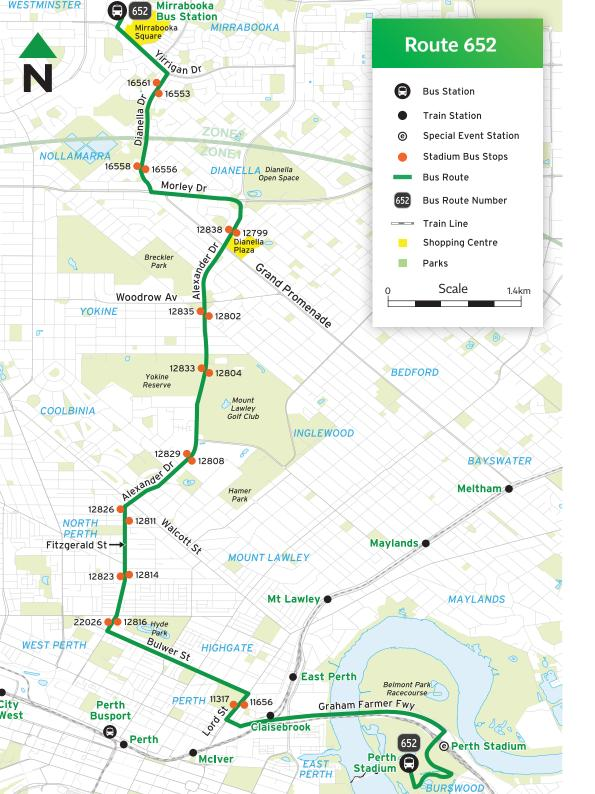


Route 650 Karrinyup Bus Station via Innaloo

To Optus Stadium

Stop Number		Location
11561	Θ	Karrinyup Bus Station (Stand 4)
19063		Huntriss Rd before Barnes St
19065		Huntriss Rd after Beatrice St
12566		Scarborough Beach Rd after Grant St
11480		Liege St before Blackbutt Rd
11483		Pearson St before Hale Rd
11486		Pearson St before Goldfinch Av
11491		Selby St after Flynn St
12768		Cambridge St after Marlow St
12773		Cambridge St after McKenzie St
12776		Cambridge St after Woolcott Ln
12780		Cambridge St after Holyrood St
	Θ	Perth Stadium Bus Station

Stop Number		Location
	Θ	Perth Stadium Bus Station
12726		Cambridge St after Abbotsford St
12731		Cambridge St - St John of God Hospital
12734		Cambridge St after Daglish St
12737		Cambridge St before Marlow St
17448		Selby St before Herdsman Pde
11526		Pearson St after Mountainbell Rd
11527		Pearson St after Hale Rd
19229		Liege St after Blackbutt Rd
11464		Scarborough Beach Rd after Muriel Av
19170		Huntriss Rd after Beatrice St
19173		Huntriss Rd before Newborough St
11561	Θ	Karrinyup Bus Station (Stand 4)

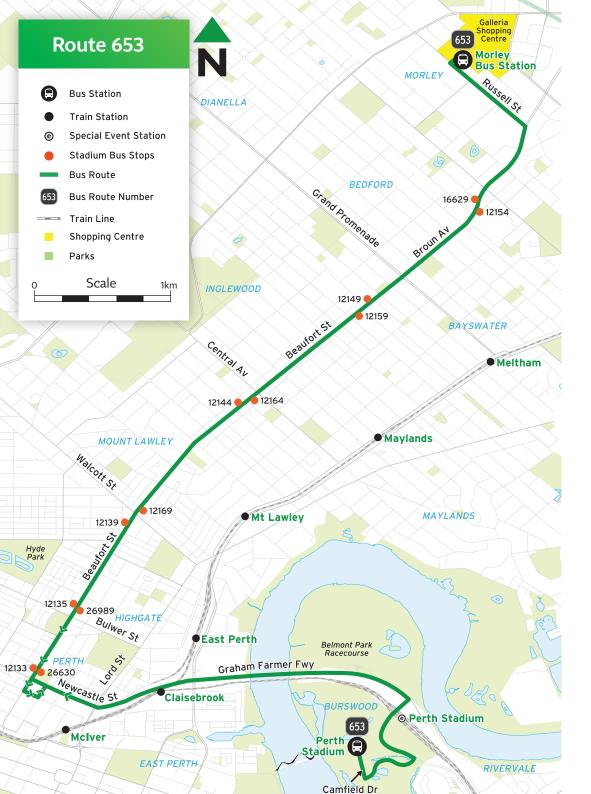


Mirrabooka Bus Station via Alexander Drive

To Optus Stadium

Stop Number		Location
12544	Θ	Mirrabooka Bus Station (Stand 12)
16553		Dianella Dr after Majestic Pde
16556		Dianella Dr after Oliver St
12799		Alexander Dr after Waverely St
12802		Alexander Dr before Homer St
12804		Alexander Dr - Inglewood Aquatic Centre
12808		Alexander Dr before Bradford St
12811		Fitzgerald St after Russell Av
12814		Fitzgerald St before Forrest St
12816		Fitzgerald St after Vincent St
11656		Lord St after Coolgardie Tce
	Θ	Perth Stadium Bus Station

Stop Number		Location
	Θ	Perth Stadium Bus Station
11317		Lord St before Murchison Tce
22026		Fitzgerald St after Bulwer St
12823		Fitzgerald St before View St
12826		Fitzgerald St after Nova L
12829		Alexander Dr after Bradford St
12833		Alexander Dr - Inglewood Aquatic Centre
12835		Alexander Dr before Woodrow Av
12838		Alexander Dr after Grand Prom
16558		Dianella Dr before Oliver St
16561		Dianella Dr after Cottonwood Cr
12544	Θ	Mirrabooka Bus Station (Stand 12)

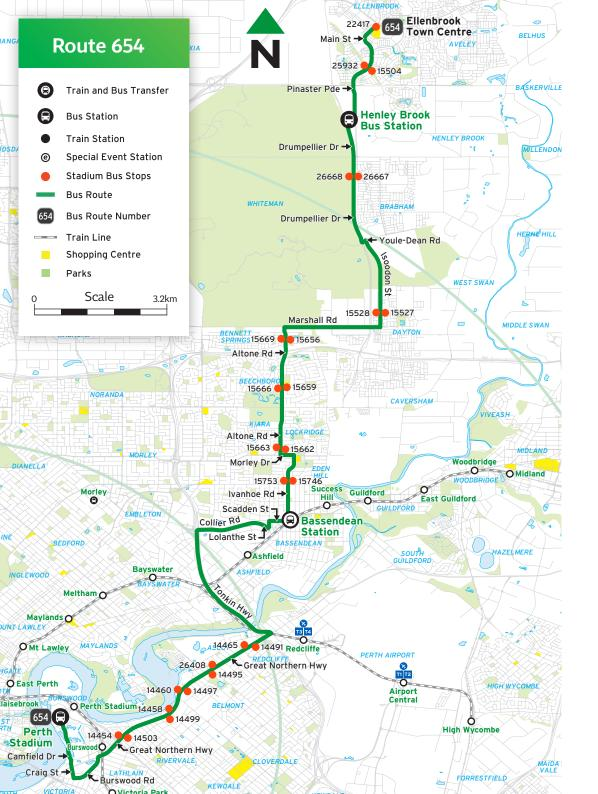


Morley Bus Station via Beaufort Street

To Optus Stadium

Stop Number		Location
11361	Θ	Morley Bus Station (Stand 6)
12154		Beaufort St before May St
12159		Beaufort St after Stuart St
12164		Beaufort St after Central Av
12169		Beaufort St before Walcott St
26989		Beaufort St before Bulwer St
26630		Beaufort St after Parry St
	Θ	Perth Stadium Bus Station

Stop Number		Location
	Θ	Perth Stadium Bus Station
12133		Beaufort St after Newcastle St
12135		Beaufort St after Bulwer St
12139		Beaufort St before Grosvenor Rd
12144		Beaufort St after Fourth Av
12149		Beaufort St before Nelson St
16629		Beaufort St after Lawrence St
11361	Θ	Morley Bus Station (Stand 6)

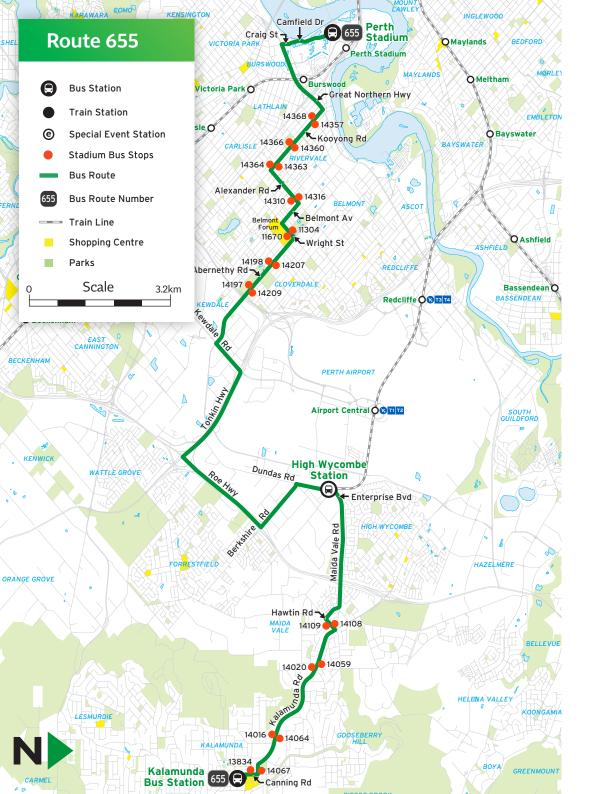


Ellenbrook Town Centre via Bassendean Station

To Optus Stadium

Stop Number	Location
22417	Main St after The Promenade
15504	Pinaster Pde after Woodlake Bvd
27943	Henley Brook Bus Station (Stand 3)
26667	Drumpellier Dr after Charlton Wy
15527	Isoodon St after Cranleigh St
15656	Altone Rd after Spoonbill Ps
15659	Altone Rd after Amazon Dr
15662	Altone Rd before Morley Dr
15746	Ivanhoe St after Esther St
17722	Bassendean Station (Stand 1)
14491	Great Eastern Hwy before Lyall St
14495	Great Eastern Hwy after Hardey Rd
14497	Great Eastern Hwy after Hehir St
14499	Great Eastern Hwy after Belmont Av
14503	Great Eastern Hwy before Surrey Rd
	Perth Stadium Bus Station

Stop Number		Location
	Θ	Perth Stadium Bus Station
14454		Great Eastern Hwy before Norwood Rd
14458		Great Eastern Hwy after Belmont Av
14460		Great Eastern Hwy before Hehir St
26408		Great Eastern Hwy after Hardey Rd
14465		Great Eastern Hwy after Lyall St
17720	Θ	Bassendean Station (Stand 3)
15753		Ivanhoe St after Walter Rd
15663		Altone Rd after Morley Dr
15666		Altone Rd before Amazon Dr
15669		Altone Rd after Tattler Wy
15528		Isoodon St before Cranleigh St
26668		Drumpellier Dr before Charlton Wy
27946	Θ	Henley Brook Bus Station (Stand 6)
25932		Pinaster Pde after Ponte Vecchio Bvd
22418		Main St before The Promenade

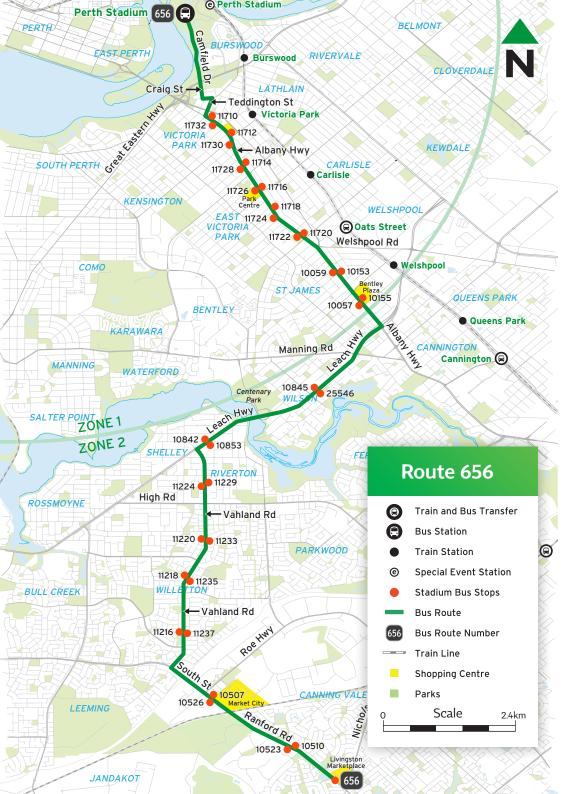


Kalamunda Bus Station via High Wycombe Station

To Optus Stadium

Stop Number		Location
13963	Θ	Kalamunda Bus Station (Stand 3)
13834		Canning Rd after Haynes St
14016		Kalamunda Rd after Saint Emilies Rd
14020		Kalamunda Rd before Watsonia Rd
14109		Hawtin Rd after Kalamunda Rd
28549	Θ	High Wycombe Station (Stand 8)
14197		Abernethy Rd after Kew St
14198		Abernethy Rd after Keane St
11670		Wright St at Belmont Forum Shopping Centre
14310		Alexander Rd before Knutsford Av
14364		Kooyong Rd before Priske Wy
14366		Kooyong Rd after Gerring Ct
14368		Kooyong Rd after Newey St
	Θ	Perth Stadium Bus Station

Stop Number		Location
	Θ	Perth Stadium Bus Station
14357		Kooyong Rd after Newey St
14360		Kooyong Rd before Gerring Ct
14363		Kooyong Rd before Alexander Rd
14316		Alexander Rd before Hutchinson St
11304		Wright St at Belmont Forum Shopping Centre
14207		Abernethy Rd after Gabriel St
14209		Abernethy Rd after Kew St
28543	Θ	High Wycombe Station (Stand 2)
14108		Hawtin Rd before Kalamunda Rd
14059		Kalamunda Rd after Scenic Dr
14064		Kalamunda Rd after Davies Cr
14067		Kalamunda Rd before Canning Rd
13965	Θ	Kalamunda Bus Station (Stand 1)

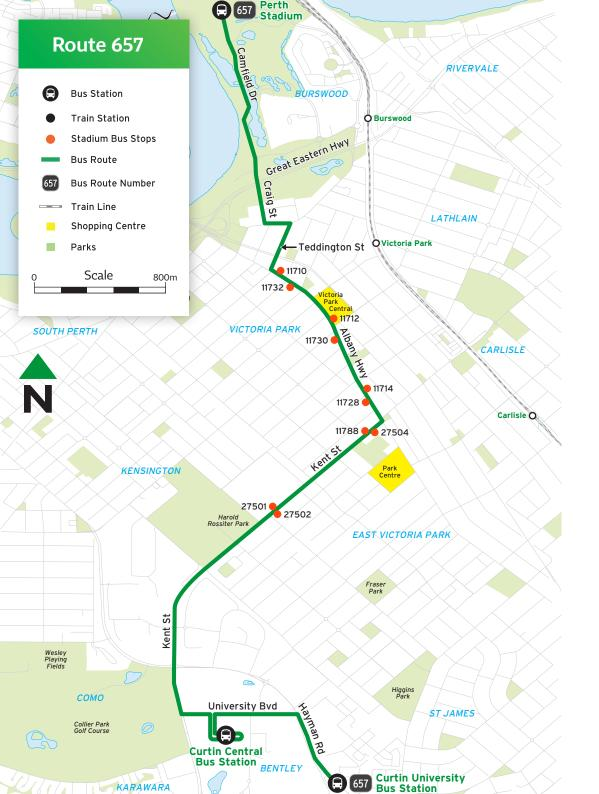


Canning Vale via Bentley Plaza

To Optus Stadium

Stop Number	Location
10520	Ranford Rd – Livingston Marketplace
10523	Ranford Rd after Wilfred Rd
10526	Ranford Rd before Bannister Rd
11216	Vahland Av after Burrendah Bvd
11218	Vahland Av after Silvertop Tce
11220	Vahland Av before Querrin Av
11224	Vahland Av after Betula St
10842	Leach Hwy after Barbican St
10845	Leach Hwy after Bungaree Rd
10057	Albany Hwy after Bedford St
10059	Albany Hwy after Walpole St
11722	Albany Hwy after Hill View Tce
11724	Albany Hwy after Balmoral St
11726	Albany Hwy after Mint St - The Park Centre Shopping Ctr
11728	Albany Hwy after Tuam St
11730	Albany Hwy before McMillan St
11732	Albany Hwy after McMaster St
	Perth Stadium Bus Station

Stop Number	Location
	Perth Stadium Bus Station
11710	Albany Hwy after Teddington Rd
11712	Albany Hwy before Duncan St
11714	Albany Hwy after Gresham St
11716	Albany Hwy - The Park Centre Shopping Ctr
11718	Albany Hwy after Dane St
11720	Albany Hwy after Ballie Av
10153	Albany Hwy before Walpole St
10155	Albany Hwy after John St
25546	Leach Hwy before Bungaree Rd
10853	Leach Hwy after Tudor Av
11229	Vahland Av after Corinthian Rd
11233	Vahland Av before Lynton Rd
11235	Vahland Av before Silvertop Tce
11237	Vahland Av after Bellona Pl
10507	Ranford Rd after Bannister Rd
10510	Ranford Rd before Wilfred Rd
10513	Ranford Rd – Livingston Marketplace

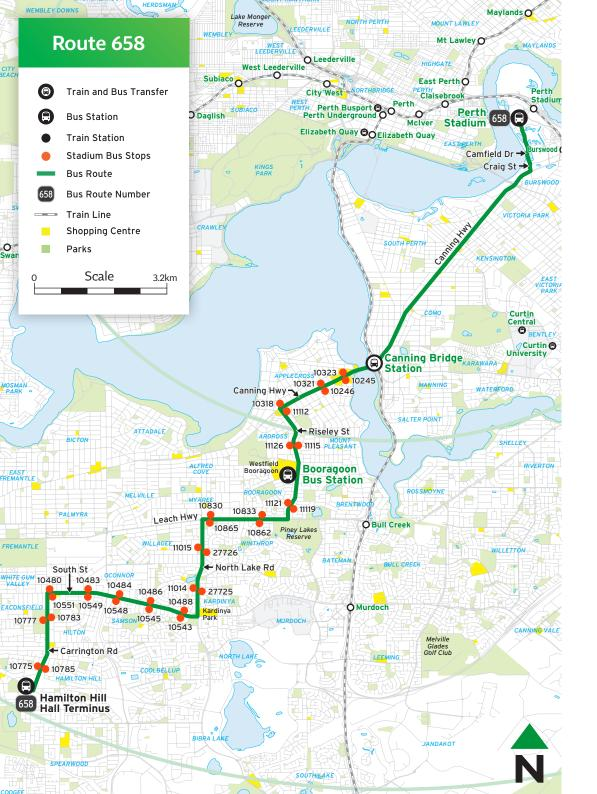


Curtin University Bus Station via Kent St and Albany Hwy

To Optus Stadium

Stop Number		Location
11701	Θ	Curtin University Bus Station (Stand 6)
27936	Θ	Curtin Central Bus Station (Stand 9)
27501		Kent St after Devenish St
11788		Kent St before Albany Hwy
11728		Albany Hwy after Tuam St
11730		Albany Hwy before McMillan St
11732		Albany Hwy after McMaster St
	Θ	Perth Stadium Bus Station

Stop Number		Location
	Θ	Perth Stadium Bus Station
11710		Albany Hwy after Teddington Rd
11712		Albany Hwy before Duncan St
11714		Albany Hwy after Gresham St
27504		Kent St after Albany Hwy
27502		Kent St before Devenish St
27936	Θ	Curtin Central Bus Station (Stand 9)
11697	Θ	Curtin University Bus Station (Stand 3)

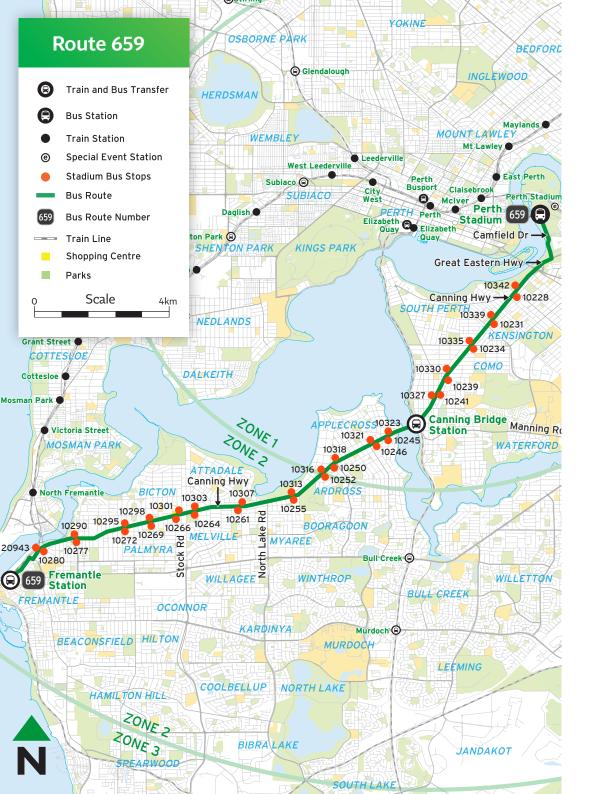


Hamilton Hill via Booragoon Bus Station and Canning Bridge Station

To Optus Stadium

Stop Number	Location
25562	Hamilton Hill Hall
10775	Carrington St before Mortlock St
10777	Carrington St before Rennie St
10480	South St before Victor St
10483	South St after Stockdale Rd
10484	South St after Yarrick St
10486	South St after Plane Tree Gr
10488	South St before North Lake Rd
11014	North Lake Rd before Le Souef Dr
11015	North Lake Rd after Archibald St
10830	Leach Hwy after North Lake Rd
10833	Leach Hwy after Marcus Av
11121	Riseley St after Allerton Wy
11132	Booragoon Bus Station (Stand D2)
11126	Riseley St after Glencoe St
10318	Canning Hwy after Riseley St
10321	Canning Hwy before Ullapool Rd
10323	Canning Hwy before Kishorn Rd
23846	Canning Bridge Station (Stand 1)
	Perth Stadium Bus Station

Stop Number	Location
	Perth Stadium Bus Station
11968	Canning Bridge Station (Stand 4)
10245	Canning Hwy after Ogilvie Rd
10246	Canning Hwy after Sleat Rd
11112	Riseley St before Kearns Cr
11115	Riseley St before Glencoe Rd
11132	Booragoon Bus Station (Stand D2)
11119	Riseley St after Allerton Wy
10862	Leach Hwy Ross Park
10865	Leach Hwy before North Lake Rd
27726	North Lake Rd before Archibald St
27725	North Lake Rd after Somerville Bvd
10543	South St after North Lake Rd
10545	South St before Mccombe Av
10548	South St before Stock Rd
10549	South St after Collick St
10551	South St before Carrington St
10783	Carrington St before Rennie St
10785	Carrington St after Mortlock St
25562	Hamilton Hill Hall



Fremantle Station via Canning Hwy

To Optus Stadium

Stop Number	Location
10429	Fremantle Station (Stand 2)
20943	Queen Victoria St at the Fremantle Traffic Bridge
10290	Canning Hwy before Preston Point Rd
10295	Canning Hwy before Westbury Cr
10298	Canning Hwy before Point Walter Rd
10301	Canning Hwy before Waddell Rd
10303	Canning Hwy before Princep Rd
10307	Canning Hwy after Ince Rd
10313	Canning Hwy before Francis Rd
10316	Canning Hwy after Collier St
10318	Canning Hwy after Riseley St
10321	Canning Hwy before Ullapool Rd
10323	Canning Hwy before Kishorn Rd
23846	Canning Bridge Station (Stand 1)
10327	Canning Hwy after Cale St
10330	Canning Hwy after Thelma St
10335	Canning Hwy before Norton St
10339	Canning Hwy after Collins St
10342	Canning Hwy after Berwick St
	Perth Stadium Bus Station

Stop Number	Location
	Perth Stadium Bus Station
10228	Canning Hwy before Gwenyfred Rd
10231	Canning Hwy before Collins St
10234	Canning Hwy before Birdwood Av
10239	Canning Hwy after Orchid Ln
10241	Canning Hwy before Cale St
11968	Canning Bridge Station (Stand 4)
10245	Canning Hwy after Ogilvie Rd
10246	Canning Hwy after Sleat Rd
10250	Canning Hwy after Riseley St
10252	Canning Hwy after Collier St
10255	Canning Hwy after Doney St
10261	Canning Hwy after Rome Rd
10264	Canning Hwy after Princept Rd
10266	Canning Hwy after Hope Rd
10269	Canning Hwy after McKimmie Rd
10272	Canning Hwy after Antony St
10277	Canning Hwy after Council Pl
10280	Queen Victoria St at the Fremantle Traffic Bridge
10429	Fremantle Station (Stand 2)



Perth CBD via St Georges Tce and Adelaide Tce

To Optus Stadium

Stop Number	Location
10121	St Georges Tce Stand C (before William St)
10126	St Georges Tce Stand B D (after William St)
10130	St Georges Tce Stand B (before Pier St)
10133	St Georges Tce Stand B E F (after Irwin St)
10135	Adelaide Tce before Hill St
10136	Adelaide Tce before Bennett St
10137	Adelaide Tce before Plain St
10139	Adelaide Tce Westend Causeway
	Perth Stadium Bus Station

Stop Number		Location
	Θ	Perth Stadium Bus Station
10071		Adelaide Tce Westend Causeway
10072		Adelaide Tce after Plain St
10073		Adelaide Tce after Bennett St
10074		Adelaide Tce after Hill St
10079		St Georges Tce Stand R S (after Irwin St)
10088		St Georges Tce Stand N O P (before William St)
10090		St Georges Tce Stands O S T (after William St)

Visit us online

transperth.wa.gov.au

Get the app

Download our free iPhone[®] or Android[™] app

Call us

InfoLine: 13 62 13 (TIS 13 14 50) Hearing or speech impaired? Call via NRS on 133 677

Visit an InfoCentre

Elizabeth Quay Bus Station Perth Busport Perth Station Perth Underground Station


Sign up for My Account via the Transperth website and activate My Alerts to receive email notifications of changes or disruptions to services.

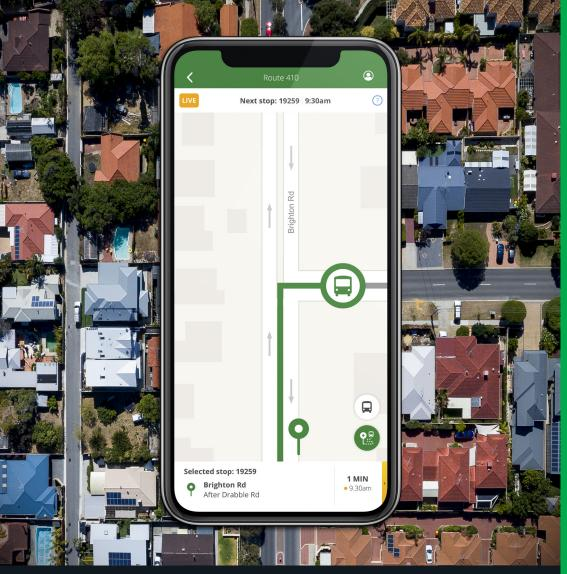
Track Transperth live

The Transperth app is officially here, with live bus, train and ferry tracking available at your fingertips, so you'll be able to see where your service is at any point along its journey.

In addition to live service tracking, you can access My Account to make changes to your SmartRider and My Alerts on the go, view your Autoload and manage your car and bike parking at stations.

If you'd like to learn more about how the app will improve your journey, visit transperth.wa.gov.au





PLAN YOUR JOURNEY

transperth.wa.gov.au





Public Transport Authority

